Hugo's Pioneers

Robertshaw

Born: Birth Place: Father's Birth Place: Mother's Birth Place:

???

Born: Birth Place: Father's Birth Place: Mother's Birth Place:

1885 Trimble Homestead In

1885 Clementina Trimble was issued a homestead patent for 171.66 acres in Hugo, Oregon (Patent No. 1781).



1. Bureau of Land Management (BLM), General Land Office (GLO) Records. 2007. Official Federal Land Records Site (http://www.glorecords.blm.gov/). Internet.

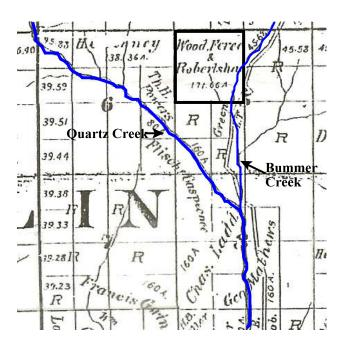
2. Hugo Neighborhood. 2007. *Hugo Pioneers*. Map Of Federal Land Transfer in Hugo, Oregon. Hugo, OR.

 Koch, Joseph , Draughtsman. 1895 Official Josephine County, Oregon. Map. Scale 1 inch = 1 mile. Meston - Dygert Book M'F'G. Portland, OR.
USDA, Forest Service, North Pacific Region, National Forest Rogue River & Siskiyou. 1939 - 1940. Project F.S. 6-66. Designating Symbol GIZ.
U.S.G.S. 1998. Merlin, OR 1998. Merlin Quadrangle: 7.5 minute

topographic series, scale 1:24,000, and contour interval 40 feet. Denver, CO.

The Robertshaw Family, Hugo Pioneers: ca.,1890s -19??

1895 At some point Trimble sold her homestead and by 1895 is was owned by Wood Feree and Robertshaw.³

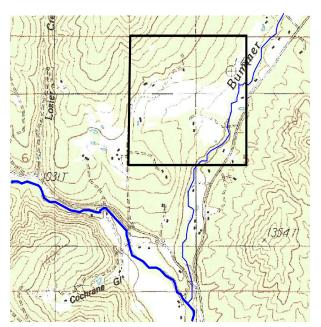


Robertshaw 160 Acre Quartz Creek Ranch: 1895

1939 The 1939 aerial photograph clearly shows the work in clearing pasture by the Trimbles and others of the relatively mild slope east of Bummer Creek.⁴

Bummer Creek Ranch

1998 The 1998 USGS topographic Merlin Quadrangle map covers the old Trimble Homestead and Robertshaw Ranch.⁵



Old Trimble Homestead: 1885, Robershaw Ranch: 1895, & On Moderan Topographic Map: 1998

Want more information? Contact an officer of the *Hugo Neighborhood* on how you can become involved in your community's history and land use.

Hugo Neighborhood Association & Historical Society's Mission

This information brochure is one of a series of documents published by the Hugo Neighborhood Association & Historical Society (Hugo Neighborhood). It is designed to be shared with neighbors for the purpose of helping protect our rural quality of life by promoting an informed citizenry in decisionmaking. The Hugo Neighborhood is an informal nonprofit charitable and educational organization with a land use and history mission of promoting the social welfare of its neighbors.

Land Use & History

The *Hugo Neighborhood's* land use mission is to promote Oregon Statewide Goal 1 — Citizen Involvement, and to preserve, protect, and enhance the livability and economic viability of its farms, forests, and rural neighbors. It will act, if requested, as a technical resource assisting neighbors to represent themselves.

Its history mission is to educate, collect, preserve, interpret, and research its local history and to encourage public interest in the history of the Hugo area.

Volunteer membership dues are \$10.00 annually per family and normally used for paper, ink, envelopes, publications and mailings. Send us your e-mail address if you want to know what we are doing.

> Email: hugo@jeffnet.org Web Page: http://www.hugoneighborhood.org/ Edited by Jean Boling, Karen Rose, Wayne McKy, & Mike Walker

HNA&HS Officers

Wayne McKy, Chair 6497 Hugo Road Grants Pass, Oregon 97526

Mike Walker, Education Chair 3388B Merlin Rd #195 Grants Pass, Oregon 97526

Web Master

Karen Rose, Web Master 575 Red Mountain Drive Grants Pass, Oregon 97526

Josephine County Historical Society

Jean Boling, Historic Sites Chair 214 NW Booth Street Grants Pass, Oregon 97526


Not Quality Controlled, Nor Edited

Brochure 67 in Hugo's Pioneers Brochure Series HNA&HS 2008/2011 - 67 C:\Documents and Settings\mike\My Documents\Genealogy\History_Brochures\People Pioneers 1800s\BROCHURE 67 Robertshaw 01308.wpd

ROBERTSHAW FAMILY: HUGO PIONEERS

Very Draft Brochure 67 in Hugo's Pioneers Brochure Series





Clementina Trimble's Old Homestead: 1885 On 1939 Aerial Photograph

> January 13, 2008 Updated July 5, 2011

Hugo Neighborhood Association & Historical Society Josephine County Historical Society