Jacksonville Road (JR) Of Applegate Trail (*Trail*): Niday DLC Survey (JA-10C)¹

Hugo's Jacksonville Road (JA) from Willamette Valley to Jacksonville (route of the Applegate Trail) is located in Josephine County, Oregon from Louse Creek in the south to Grave Creek in the north. There are 17 General Land Office (GLO) surveyed points of interest (POIs) along the JR in Hugo's area of interest.² JA-10C is not a GLO survey; it is a DLC survey.

NIDAY DLC SURVEY JA-10C

POI Name Niday DLC Survey³ ■ JA-10C.
POI ID Code OR-AT-00-34-06-n/a-n/a-JA-10C.
1857 DLC Survey Notes for C 40 POI Page 351.
C 40, T. 34 S., R. 6 W., W.M.
Niday DLC Notification No 692

West on north boundary of C 40 <u>Chains/Links</u> 21/50 Enter prairie bears N. & S 24/00 Road course N.W. & S. E. & Enter

- **Cultivated field N.W.** [24 chains = 1.584'; 1,683' - 1,584' = 99' which places the JA Road very close to Monterico Road between El Conejo Drive and Monteflora Road.] [DLC C-40 No. 4]
- 25/50 Set post for corner [INT ELL DLC No. 40] from which [25 chains = 1,650'; 1 link = 7.92" x 50 links = 396"/12 = 33' + 1,650' = 1.683']

a W. Oak 12 in dia. bears N 17½" W 304 lks a DO 12 in dia. bears S64" W 129 lks Raised a mound of rock.


 General Surveyor Office of Oregon. Subdivision Lines For 1856 Map (T.34., R. 6. W., Willamette Meridian). Field Notes. Surveyor Luke G Hyde. Contract February 19, 1855; Surveyed March 31, 1856; Hugo Neighborhood. 2006. *Hugo's Applegate Trail Field Notes*. Brochures 10A - 10D in Emigrant Trail Series. Hugo, OR.

Diaries, Journals, & Reminiscences²

Monterico Road JA-10C locates the JA Road almost on the Monterico Rd. between El Conejo Drive and Monteflora Rd. It reduces the unknown from sites approximately a mile apart (JA-10A to JA-11) to ¹/₂ mile apart and confirms working hypothesis that Monterico Rd where it is orientated NW & SE is the *Trail*.

Latitude & Longitude POI Calculated³

42° 34' 22.1" North Latitude. Need QC. 123° 22' 15.7" West Longitude. Need QC.



POI Located With GPS/C.S./Interpretative Sign No.

Hiram Niday's Survey for his Donation Land Claim (DLC): February 3, 1857

Downloaded from BLM web site February 10, 2010 http://www.blm.gov/or/landrecords/survey/yNoteVie w1_2.php?D00300R0350003520 OR-D0030. Hiram Niday: 1857 Survey No. 40, Surveyor S. Truax.

Donation Land Claim (DLC) & Josephine County Surveys (C.S.) & Maps¹

Stakeholderss: 1. Wilbur & Shirley Cartwright, Tax Lot 625, Sect. 35, T.34S., R.6W., W.M., 5.0 acres, & 2. Howard & Juanita Walker, Tax Lot 500, Sec. 35C, T.34S., R.6W., W.M., 5.71 acres.

OCTA Trail Classification Class ⁽³⁾ Verified Trail or Class ⁽⁴⁾ Verified Altered Trail.⁴ Coherence Rule Linear Uniformity. Yes Corroborative Rule Confirming Evidence. Yes Collateral Rule Physical/Topo Evidence. No Correlation Rule Overall Agreement. Yes

Be Respectful Do not trespass. JA-10C is located on private property not open to the public.

More Information Contact a member of the Hugo Emigrant Trails Committee.

2. Rose, Karen. 2006. Hugo Emigrant Trails Committee, Hugo Neighborhood Association & Historical Society. Hugo's Applegate Trail Diaries, Journals & Reminiscences Project. "Yellow Book Project" For Participants of the Diaries, Journals and Reminiscences Sub-Committee. Hugo, OR. Hugo Neighborhood. 2005 Diaries & Journals. Brochure 11 in Emigrant Trail Series. Hugo, OR; Hugo Neighborhood. 2006 Diaries, Journals & Reminiscences Sub-Committee, Brochure 11B in Emigrant Trail Series. Hugo, OR. 3. Hiram Niday's Survey for his Donation Land Claim (DLC): February 3, 1857 4. Office of National Trails Preservation & Oregon-California Trails Association (P.O. box 1019, Independence, MO, 64051-0519, 816-252-2276, octa@indepmo.org). July 2002, 4th edition. Mapping Emigrants Trails MET Field Manual.



Karen Rose At INT ELL DLC No. 40 Corner

Hugo Emigrant Trails Committee

Hugo is blessed with a rich heritage of historic roads, rough though they were. The *Hugo Emigrant Trails Committee* was formed to bring together all those who want to learn more about the early transportation in the area, from the casual admirer to the dedicated researcher. Its aim is to collect and record information about Hugo's emigrant trails, especially its two historic 1850s General Land Office mapped roads, and to share this information (e.g., through *Hugo History Day*, talks, hikes, group visits, training exercises, workshops, publications, web sites, etc.).

> Karen Rose, Co-Project Leader Mike Walker, Co-Project Leader

Diaries, Journals & Reminiscences SubCommittee Karen Rose Janet McKy Kelly & Berneata Rarey Glen Campbell Norm Tieman Joe & Leta Neiderheiser Kristen Boyce Kathy Burkey Penny Shipley Mike Walker

General Land Office Field Survey SubCommittee Glen Campbell Jim & Rene Ford Joe Neiderheiser Kelly Rarey Mike Walker Chris Wytcherley

C:\Documents and Settings\mike\My Documents\Genealogy\Applegate Trail GLO Surveyed Points\JA10 Moument Drive\BROCHURE 14C JA Mounument Drive_JA10C 080910.wpd

Hugo Neighborhood Association & Historical Society's Mission

This information brochure is one of a series of documents published by the Hugo Neighborhood Association & Historical Society (*Hugo Neighborhood*). It is designed to be shared with neighbors for the purpose of helping protect our rural quality of life by promoting an informed citizenry in decisionmaking. The *Hugo Neighborhood* is an informal nonprofit charitable and educational organization with a land use and history mission of promoting the social welfare of its neighbors.

Land Use & History

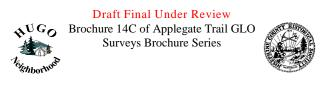
The Hugo Neighborhood's land use mission is to promote Oregon Statewide Goal 1 — Citizen Involvement, and to preserve, protect, and enhance the livability and economic viability of its farms, forests, and rural neighbors. It will act, if requested, as a technical resource assisting neighbors to represent themselves.

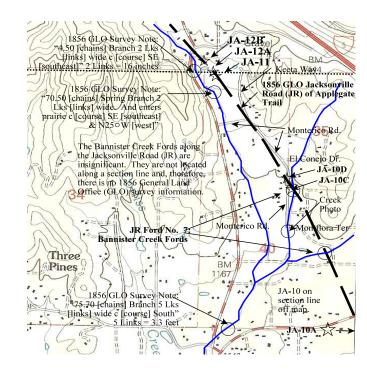
Its history mission is to educate, collect, preserve, interpret, and research its local history and to encourage public interest in the history of the Hugo area. Volunteer membership dues are \$10.00 annually per family and normally used for paper, ink, envelopes, publications and mailings.

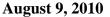
Hugo Neighborhood 3388B Merlin Rd # 195, Grants Pass, Oregon 97526 541-471-8271 Email: hugo@jeffnet.org

> Edited by Jean Boling, Kelly Rarey, Karen Rose, & Mike Walker

JR Of Applegate Trail: Niday DLC Survey (JA-10C)







Hugo Emigrant Trails Committee Hugo Neighborhood Association & Historical Society Josephine County Historical Society